

#### Saturday 24 June 2023

# Your transport guide

How to get to, around and home from, the 5 Lands Walk using

## Trains, ferries and our free Busways shuttle bus service

Transport sponsored by





#### **Getting here by train**

The nearest train station to the 5 Lands Walk is Woy Woy, on the Sydney to Newcastle line.

For timetable and fare information, contact Sydney Trains

Website https://transportnsw.info/trip#/trip

Phone 131 500

brochure.

Catch the train to Woy Woy station, then board the Busways bus to Ettalong Ferry Wharf to catch our free Busways shuttle bus to the start at MacMasters Beach.

The best buses to catch are numbers 53 and 64

For timetable and fare information Phone 131 500

#### **Getting here by ferry**

The Palm Beach ferry operates regularly from Palm Beach to Ettalong. Fare is \$24.40 return, \$12.20 concession or child (price correct at time of printing). Timetables are shown in this

Our free Busways shuttle bus will meet the ferry to take you to the start at MacMasters Beach. Our shuttle bus can then return you to Ettalong from MacMasters Beach.

#### **Getting here by car**


If you are driving, we recommend you leave your car at Terrigal and catch our free Busways shuttle bus to the start at MacMasters Beach. Then walk the 5 Lands Walk back to Terrigal or take the shuttle bus back to Terrigal to collect your car. Parking at MacMasters Beach is **EXTREMELY** limited.

This brochure shows you details of our free Busways shuttle bus service that operates during the day to help you get around if you don't want to walk the whole way.

# Look out for our free shuttle bus stops



### Getting to the start by train, bus or ferry



Trains from Sydney, Wyong and Newcastle

(www.sydneytrains.info)

Public Bus (no 53 and 64) to Ettalong

#### Ferry, Palm Beach to Ettalong

Departs Palm Beach AM

7.30, 9.00, 10.30am

PM

12.00, 2.00, 3.00, 4.00, 5.00

Terrigal: Free shuttle bus from The Haven, Terrigal to Crowne Plaza, Pinetree Lane entrance, then express to MacMasters Beach

7.00am to 11.00am Every 10 minutes



# Free Parking at 2 locations at Terrigal

Wilson Road Car Park Terrigal Haven



Here be whales

### Ettalong Wharf

Ettalong Ferry wharf, free shuttle bus express to MacMasters Beach + return

7.00am to 5.30pm

Meets the AM ferries from Palm Beach, and frequently on demand

## **MacMasters** Beach

Bus set down in Warri Cresc MacMasters Beach, then 700 m walk down hill

from bus stop to registration and start at the Surf Club

alm Beach Ferry wharf

Image © 2016 Aerometrex Image © 2016 TerraMetrics Data SIO\_NOAA\_U.S. Navv\_NGA\_GEBCC

Goog

### Getting around during the day – using the free Busways shuttle bus service

Buses will operate as close to this timetable as possible, you will find the timetable at www.5landswalk.com.au/transport-parking. We may need to vary the timing of frequency, arrivals or departures depending on weather, traffic and demand.

Serious interruptions or changes will be published on our website *5landswalk.com.au* and our Facebook page facebook.com. au/5landswalk.

Buses will operate as close to the timetable as possible.

Look out for our free shuttle bus stops

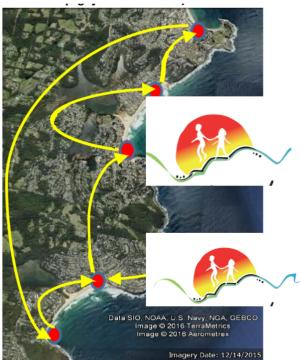
SARANS MALE
S

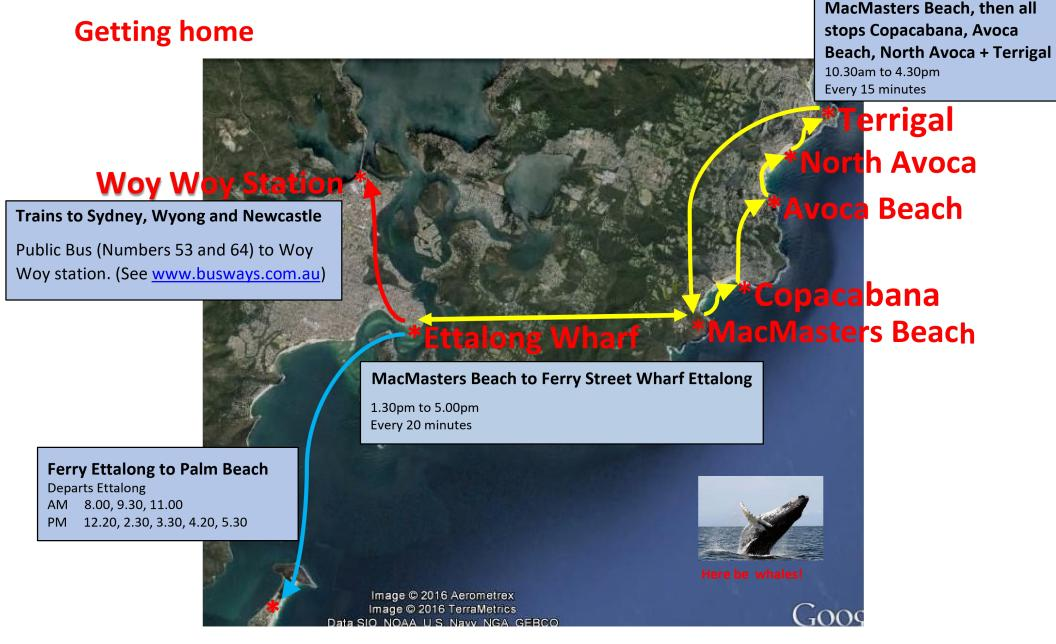
Terrigal North Avoca Avoca Beach

Captain Cook Lookout

Copacabana

MacMasters Beach





**Bus service: Terrigal to** 

**Palm Beach Ferry Wharf**